

ARTICLE

Journal of Zoological Research http://ojs.bilpublishing.com/index.php/jzr



Butterfly Diversity on a Southeast Florida Military Base Located within an Urban Matrix

Sandy Koi^{1*} Craig van der Heiden²

1. Conservation Associate, Entomology, Institute for Regional Conservation, 100 E. Linton Blvd., Suite 302B, Delray Beach, Florida, 33483, USA

2. 5800 S.W. 188 Avenue, Southwest Ranches, FL, 33332, USA

ARTICLE INFO

Article history Received: 30 June 2020 Accepted: 14 July 2020 Published Online: 20 August 2020

Keywords:

Air Force Butterflies Habitat alteration Invertebrates Agriculture

ABSTRACT

South Florida is a renowned 'hotspot' for rare and endemic taxa, with insects and plants found in few other ecosystems. Specialized species evolved in Florida's stochastic climate, adapting to seasonal drought and flooding, hurricanes and high-wind tropical storms. As human population growth and development increased, and natural ecosystems disappeared, or became increasingly degraded, at-risk taxa now face additional threats, such as urban pesticide use and fragmented remnant habitats. The ability of species to adapt to these changing ecological factors is one of the dynamics that either impacts their fitness to greater survival or drives extirpation or extinction. Butterflies are native indicator species that can be used to document environmental conditions affecting many other taxa. Butterfly surveys were conducted over 16 months on an active military air reserve base located within a mosaic of densely populated urban, commercial, industrial, residential, and agricultural matrices in Homestead, southeast Florida. Butterfly species richness, abundance and diversity were documented, providing valuable base-line data for on-going butterfly monitoring, and the importance of this site's relatively healthy remnant ecosystems was evidenced by the supporting host plants for 20 migratory butterflies in 40 species. In addition, the air reserve base acts as refugia for many rare, endangered, and threatened federal and state-listed plants as well.

1. Introduction

Southeast Florida is a recognized 'hotspot' for biodiversity^[1], home to endemic rare plants and animals found nowhere else in the world, many of which are located in globally endangered ecosystems such as globally endangered pine rocklands^[2] and tropical hardwood hammocks^[3]. Even as human-tolerant and still common wildlife such as raccoons and opossums are squeezed into decreasing suitable habitat fragments within urban matrices, the less-mobile, once-abundant species, including small invertebrates, may become extirpated or extinct ^[4-12]. Remaining islands of natural ecosystems are often infested with non-native, invasive plant and animal species which exacerbate the ability of native wildlife to survive ^[5,7,9,11-17]. In addition, these fragments of remnant

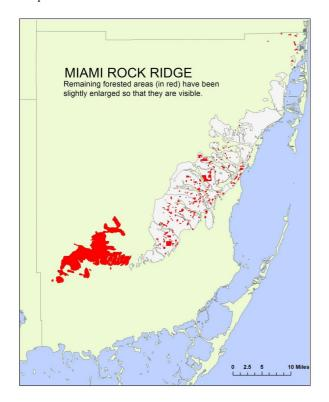
*Corresponding Author:

Sandy Koi,

Conservation Associate, Entomology, Institute for Regional Conservation, 100 E. Linton Blvd., Suite 302B, Delray Beach, Florida, 33483, USA;

Email: sandykoi2009@gmail.com; koi@regionalconservation.org

habitat are usually surrounded by unsuitable, hostile environment with little safe connectivity between extant parcels ^[11,18-22]. The original pine rockland habitat, dominated by slash pines (*Pinus elliottii* var. *densa*) and rare endemic plants ^[23-26] has been reduced to less than 1.5% (Figure 1). Isolated safe haven areas (refugia) are often in danger of being lost to further commercial development, or agricultural areas, affecting population size, survival and dispersal capabilities ^[7,11,12,16,27-30].



FAIRCHILD TROPICAL BOTANIC GARDEN

Figure 1. Remnant pine rockland areas remaining in Miami-Dade County are colored red; light gray outlines indicate original range

Source: Fairchild Tropical Botanic Garden.

Developed arenas invite increased use of pesticides and non-native vegetation, and vast agricultural monocultures not only use potentially harmful agrochemicals, insecticides and herbicides ^[15,31-35] but also heavy machinery that further degrades the soil structure and native vegetation (including removal of "weeds" that act as host plants for insect larvae and nectar sources for adult insects) ^[36]. In addition, South Florida agricultural lands consist of "rockplowed" limestone outcrop, a process developed in the 1950's to make use of the substrate called "Miami oolite" ^[37] for agriculture. Many butterfly species that inhabit this unique environment are endemic to southeast Florida and are often rare or localized ^[8,22,38-40]. Four species are considered endangered by the United States Fish and Wildlife Service ^[41]: Bartram's scrub-hairstreak (*Strymon acis bartrami*), Schaus swallowtail (*Heraclides aristodemus ponceanus*), Florida leafwing (*Anaea troglodyta florida-lis*) and Miami blue (*Cyclargus thomasi bethunebakeri*) ^[42]. Three additional species of butterflies in south Florida are protected by the Florida Wildlife Conservation Commission ^[43] and 26 are considered "imperiled" in south Florida by the State of Florida's Imperiled Butterfly Work Group, a subset of the Florida Wildlife Conservation Commission ^[43], which was formed in 2008 to study declining lepidoptera. Two species are now considered extinct, zestos skipper (*Epargyreus zestos oberon*) and Meske's rockland grass skipper (*Hesperia meskei pinocayo*) ^[43].

Surveys of butterfly populations have been used as an important monitoring protocol for ecological and biodiversity indicators for many years ^[12,39,44-48]. Our butterfly surveys show that the butterflies and plant species listed by the USFWS or FWC as endangered or threatened have safe refugia on the Homestead Air Reserve Base (HARB) (Figure 2); it is also valuable conservation data, strengthening long-term data collection that has been done in the Homestead area in nearby critical butterfly units ^[49] (Figure 3).



Figure 2. Homestead Air Reserve Base and surrounding matrices, located in southeast Florida

Source: Florida Natural Areas Inventory, 2002. Environmental Systems Research Institute 2002.

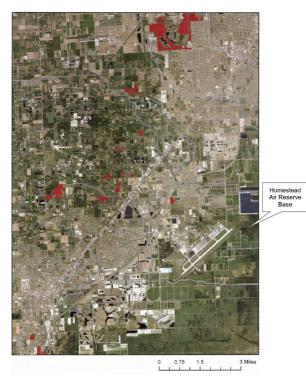


Figure 3. Critical butterfly habitat units (in red) located within proximity of Homestead Air Reserve Base

Source: M. Andrejko

2. Location and Description of Survey Units

Homestead Air Reserve Base (HARB) is an active military base located in southern Miami-Dade County, in Homestead, Florida (25° 29' 9.752", -80° 23' 27.298"). The base is located approximately 20 miles south-southwest of the city of Miami and about 1.5 miles inland from Biscayne National Park and the Atlantic Ocean (Figure 1). HARB is nestled within densely populated urban, commercial, industrial, residential, and agricultural matrices. The surrounding natural areas include globally endangered pine rockland fragments, fresh-water marshes containing low-lying herbaceous plants, coastal beaches with heavily used public and commercial boating facilities, tropical hardwood hammock fragments, mining operations, industrial complexes and derelict abandoned properties (Figure 2). Agricultural fields are the predominant landscape interspersed with residential, commercial and industrial facilities (such as limestone and sand mining). Critical butterfly habitat units, protected natural areas owned and maintained by Miami-Dade County, or in some cases by private landowners, are located south, west, and north of the airbase ^[40,50] (Figure 3).

HARB currently contains 1,943 acres; numerous ownership changes since the 1940's and a number of powerful hurricanes have caused significant damage over the years, reducing the original base acreage by nearly half. Large portions were sold or transferred as excess property after Hurricane Andrew in 1992^[51]. The areas within the base are divided into fourteen "Land Management Units" [51] (Table 1); 1,000 acres are described as "heavily modified pine rockland habitat" [51]. The airfield itself covers 945.3 acres, nearly half of the remaining land area. Most of the units were either off-limits for surveys because of concern for safety, such as ordnance storage, or because of military practices, such as training sessions or other air force activities. Some 'units' actually consist of parking lots and administration buildings and were therefore not suitable for butterfly occupancy. There is a mosaic of non-native vegetation, native endangered or threatened plants, grasslands, globally threatened pine rocklands, as well as old partially developed or damaged derelict areas. A lake and wetlands were not surveyed but are part of the off-limit areas to the southeast (runway area).

Table 1. Land management units identified on the base:(Integrated Natural Resources Management plan forHomestead Air Reserve Base, Homestead, Florida Volume1, July 2009.)

Land Management Unit	Acreage		
Boundary Canal	40,400 linear ft.		
Administrative and Industrial Support	334.3 acres		
Airfield Area	945.3 acres		
Grenade Range and Reserves Area	116.6 acres		
Hush House Area	30.6 acres		
Munitions Area	122.0 acres		
Northeast Grasslands	50.5 acres		
Operable Unit (OU)-2 acre	21.1 acres		
Phantom Lake (including old Grenade Range)	93.8 acres		
Remnant Pine Rockland	5.1 acres		
SOCSouth	14.0 acres		
Southeast Triangle	51.9 acres		
Southwest Clear Zone	57.0 acres		
Twin Lakes and Wetland Fringe	40.8 acres		
Wetland marsh	34.7 acres		

3. Descriptions of Survey Areas

Pine Rockland Unit and Sample Site #7

On-going restoration at this northwest HARB pine rockland unit consisting of 5.1 acres was occurring as invasive non-native trees and exotic herbaceous vegetation were removed. The site contains mature and seedling Florida slash pine trees (*Pinus elliottii* var. *densa*), a species particular to south Miami-Dade and the Caribbean known for its extremely hard wood and high-leaved growth habit, due to being fire-adapted. The nutrient-poor limestone substrate in the rocklands has little soil or organic matter, and the pines grow slowly, making the wood dense and hard. Other native trees in the pineland area included Florida trema (*Trema micranthum*), the state-listed threatened West Indian lilac (*Miconia bicolor*) and the state tree, cabbage palm (*Sabal palmetto*). Herbaceous plants include the state-endangered pineland jacquemontia (*Jacquemontia curtsii*) and locustberry (*Byrsonima lucida*) (Figure 4).



Figure 4. Remnant pine rockland area; this site has more understory vegetation than regularly fire-maintained pine rockland areas (Copyright: Koi)

Sample Site #7, a small subset of approximately 2 acres located directly to the east of the pineland, consists of a few scattered mature and young Florida slash pines, and low-lying herbaceous native vegetation such as porterweed (*Stachytarpheta jamaicensis*), Spanish needle (*Bidens alba* var. *radiata*), and creeping ticktrefoil (*Desmodium incanum*). The federally endangered sandflax, (*Linum arenicola*), and the state-listed endangered quailberry (*Crossopetalum ilicifolium*) are also located here (Figure 5).



Figure 5. Sample site 7 contains a ruderal field with scattered non-native Australian pine seedlings (now destroyed) and native slash pine trees and seedlings. (Copyright: Abbott)

3.1 Boundary Canal Unit

The Boundary Canal unit consists of 40,400 linear feet (7.8 miles) of deep channels dug into the limestone substrate, which contain fresh water with high visibility except for a few areas polluted with urban trash that gets flushed into the canal from surrounding matrices. It harbors both native and non-native fish, and occasional ducks and wading birds, as well as numerous non-native reptiles. Fresh-water canals such as these are known to provide habitat for the Miami cave crayfish, *Procambus milleri*^[52], a federally endangered species ^[43].

Weedy non-native tree seedlings and mature trees, primarily the exotic non-native Australian pine (*Casuarina equisetifolia*), line the edges of the canals. Native shrubs, such as myrsine (*Myrsine floridana*), and cocoplum (*Chrysobalanus icaco*), grow along the banks. Maintenance protocol at the base periodically sprays herbicide along the canal edges, causing temporary die-back of all vegetation. The Boundary Canal is shaded by the Australian pine trees and non-native Brazilian pepper (*Schinus terebinthifolius*) on the northwest and south routes and has grassy banks on the western route (Figure 6).



Figure 6. The southwestern edge of the boundary canal unit has a grassy bank with scattered trees along the canal, lined with non-native Australian pine and Brazilian-pepper on the eastern edge (Copyright: Abbott)

3.2 Grenade Range and Reserves Unit

A grenade range and reserves area, still used for military practices, consists of 116.6 acres of open mowed and unmowed grasslands, and thin sand-soils lying on limestone outcrop. There is a rich variety of both native and non-native trees and vegetation. Native plants found include passionvine (*Passiflora suberosa*), porterweed, marlberry (*Ardisia escallonioides*), and sandflax (*Linum areniola*). There are sunny open areas of native and non-native grassy fields, both mowed and un-mowed. Native herbs in this unit include passionvine, Spanish needles, pencilflowers (*Stylosanthes hamata*) and native milkweed (*As*- *clepius suberosa*), and the federally endangered Small's milkpea (*Galactia smallii*). There are also burned out vehicles and other blockades from military practices on this location, but we did not monitor near these artifacts. Non-native Australian pine and Brazilian pepper trees are mixed among native trees such as gumbo limbo (*Bursera simaruba*), poisonwood (*Metopium toxiferum*) and willow bustic (*Dipholis salicifolia*) (Figures 7 and 8).



Figure 7. The practice Grenade Range and Reserves Area consisted of mowed and unmown areas, as well as the derelict vehicles used in military training sessions (Copyright: Koi)




Figure 8. The edge of the Boundary Canal northwest perimeter has a narrow grassy edge, shaded by a mix of non-native Australian pine and Brazilian-pepper trees; the semi-shaded understory contained abundant weedy nectar and host plant resources. A. Facing the canal looking west. B. Facing the trees looking east (Copyright: Koi)

3.3 Special Operations South (SOCSouth)

This 14-acre area consists of a mosaic of remnant derelict road fragments, tropical hardwood hammock, restored pine rockland, and weedy un-mowed fields. It contains twenty-six federal- and state-listed trees such as silver palm (Coccothrinax argentata), and Bahama senna (Senna mexicana var. chapmanii). Some areas are densely overgrown and heavily shaded with native plants such as the semi-invasive jack-in-the-bush (Chromolaena odorata), an excellent nectar source for both butterflies and moths, as well as bees, beetles and other beneficial insects. Herbaceous vegetation such as the federally endangered sandflax, and Small's milkpea are found here as is the state-listed endangered pineland clustervine (Jacquemontia curtsii). The area has a wide variety of small native shrubs, including beautyberry (Callicarpa americana), saltbush (Baccharis halimifolia), native trees such as wild tamarind (Lysiloma latisiliquum) and royal palm (Roystonea elata). Florida state-listed ground-covering herbs such as wild potato morning glory (Ipomoea microdactyla), Bahama ladderbrake (Pteris bahamensis) and pineland lantana (Lantana depressa). On-going non-native plant removal also occurred at this location, to remove heavy infestation of Brazilian pepper and Burma reed (Neyraudia reynaudiana) (Figure 9).



Figure 9. Weedy un-mown fields surrounded by shrubs and slash pines dominate SOCSouth; scattered sections of old pavement are also located in this unit (Copyright: Koi)

4. Materials and Methods

Nine standard "Pollard Walk" ^[44] surveys were conducted in four diverse ecosystems located on the base to document butterfly species between 09-May-2015 and 30-December-2016. Pollard walks are used throughout the world to assess butterfly populations, and primarily consist of slowly walking along pre-determined set transects or routes in the chosen site, noting butterfly species within five meters on three sides (left, right and above). Care was taken to avoid double-counting as the insects flew and close-focus binoculars were used to identify species; species were photographed whenever possible. Walks sometimes had to be cancelled because of military exercises, heavy tropical storms, or restoration work, which accounts for the unevenness of the surveys.

Richness and diversity was determined using Shannon-Weiner Diversity Index, and Simpson Dominance Index, as well as the Equitability Index, and skewness was established via Kurtosis. Identification was done by an entomologist (one of the authors, SK), aided when necessary with photographic records from a university website ^[53] and a field guide ^[54].

5. Butterfly Survey Results

Forty species of butterflies were counted, in seven families, for a total of 2,128 individuals in the nine Pollard Walks (Table 2). We recorded 469 individuals in the pineland and Sample Site #7 (Figure 10), 1,425 individuals in the Canal and Grenade Range (Figure 11), and 234 individuals in SOCSouth (Figure 12). (Boundary Canal and Grenade Range were counted as one unit because they are contiguous in the actual landscape.)

Table 2. Butterflies observed at Homestead Air ReserveBaser by standard Pollard Walks from 9 May 2015 to 30Dec. 2016, migratory status and host plants on base

Common Name	Scientific Name	Migra- tory	Hostplant(s)
Giant swal- lowtail	Papilio cresphon- tes	Yes	Wild Lime (<i>Zanthoxylum fagara</i>); Other citrus in surrounding matrix
Great southern white	Ascia	Yes	Peppergrass (Lepidium virgini- cum); Other mustards in surround- ing matrix
white	monuste		Chapman's Wild Sensitive Plant (Senna mexicana var. chapmanii)
Pink-spot sulphur	Aphrissa neleis	Yes	Wild tamarind (Lysiloma latisiliq- uum); Sabicu (L. sabicu)
Cloudless sulphur	Phoebis sennae	Yes	Deering Partridge Pea (Chamae- crista deeringiana); Sensitive Pea (C. nictitans var. aspera)
Orange-barred sulphur	Phoebis philea	Yes	False Tamarind (Lysiloma latisiliq- uum)
Large orange sulphur	Phoebis agarithe	Yes	Beggarweed (<i>Desmodium inca- num</i>); Threeflower Ticktrefoil (<i>D.</i> <i>triflorum</i>)
Little yellow	Pyrisitia lisa	Yes	Chapman's Wild Sensitive Plant (Senna mexicana var. chapmanii)
Barred yellow	Eurema daira	Yes	Partridge Pea (Chamaecrista fas- ciculata); Deering Partridge Pea (C. deeringiana)
Dainty sulphur	Nathalis iole	Yes	Spanish Needles (Bidens alba var. radiata); Cheesytoes (Stylosanthes hamata)
Martial scrub hairstreak	Strymon martialis	No	Florida trema (Trema micanthrum)
			Common Fanpetals (Sida acuta); Elliott's Fanpetals (S. elliottii)
Mallow scrub hairstreak	Strymon istapa	No	Sleepy Morning (Waltheria indica)

Fulvous hair- streak	Electros- trymon angelia	No	Brazilian-pepper (Schinus terebin- thifolius)	
Gray hair- streak	Strymon melinus	No	Common Fanpetals (Sida acuta); Elliott's Fanpetals (S. elliottii)	
			Lead Tree (Leucaena leucocephala)	
			Buttonwood (<i>Conocarpus erec-</i> <i>tus</i>); polyphagous*	
Cassius blue	Leptotes	NO.	Downy milkpea (Galactia volubi- lis); Small's Milkpea (G. smallii)	
Cassius blue	cassius		False Tamarind (Lysiloma latisiliq- uum)	
Ceraunus blue	Hemiargus ceraunus	No	Sensitive Pea (Chamaecrista nicti- tans var. aspera); Partridge Pea (C deeringiana)	
Zebra helico- nian	Heliconius charitho- nia	No	Corkystem passionvine (Passiflord suberosa)	
Julia heliconi- an	Dryas iulia	No	Corkystem passionvine (Passiflord suberosa)	
Gulf fritillary	Agraulis vanillae	Yes	Corkystem passionvine (Passiflord suberosa)	
Variegated fritillary	Euptoieta claudia	Yes	Sand Flax (<i>Linum arenicola</i>); Everglades Flax (<i>L. carteri</i>)	
Pearl crescent	Phyciodes tharos	No	Scaleleaf Aster (Symphyotrichum adnatum)	
Phaon crescent	Phyciodes phaon	Yes	Turkey Tangle Fogfruit (Phyla nodiflora); Southern Fogfruit (P. stoechadifolia)	
Buckeye, tropical	Junonia zonalis (=genove- va)	No	Blue Porterweed (Stachytarpheta jamaicensis)	
Buckeye, com- mon	Junonia coenia	Yes	False Foxglove (Agalinis fascicu- lata); Sand Flax (Linum arenicola) (?)**	
White peacock	Anartia jatrophe	Semi	Turkey Tangle Fogfruit (Phyla nodiflora); Southern Fogfruit (P. stoechadifolia)	
	5 1		Herb-of-Grace (Bacopa monnieri)	
Ruddy dagger- wing	Marpesia petreus	Yes	Strangler fig (<i>Ficus aurea</i>); Laure Fig (<i>F. microcarpa</i>)	
Monarch	Danaus plexippus	Yes	Scarlet Milkweed (Asclepias curassavica)	
Queen	Danaus gilippus	Semi	Scarlet Milkweed (Asclepias curassavica)	
Long-tailed skipper	Urbanus proteus	Yes	Beggarweed (<i>Desmodium inca- num</i>); Threeflower Ticktrefoil (<i>D.</i> <i>triflorum</i>); polyphagous*	
Dorantes longtail	Urbanus dorantes	Semi	Beggarweed (<i>Desmodium incl num</i>); Threeflower Ticktrefoil <i>triflorum</i>); polyphagous*	
Horace's duskywing	Erynnis horatius	No	Oak species (Quercus sp.)	
Tropical checkered skipper	Pyrgus oileus	No	Common Fanpetals (Sida acuta); Elliott's Fanpetals (S. elliottii)	
Neamathla skipper	Nastra neamathla	No	Bluestem grass (Andropogon sp.)	

Three-spotted skipper	Cymaenes tripuncta	No	Guinea Grass (Panicum maximu	
Clouded skip- per	Lerema accius	Yes	Saint Augustine Grass (Steno- taphrum secundatum)	
Southern skipperling	Copaeodes minimus	No	Bermuda grass (Cynoden dacty- lon)	
Least skipper	Ancy- loxypha numitor	No	Giant Cutgrass (Zizaniopsis milia- cea)	
Sachem skip- per	Atalopedes campestris	Yes	Bermuda grass (Cynoden dac- tylon); Saint Augustine Grass (Stenotaphrum secundatum)	
Fiery skipper	Hylephila phyleus	Yes	Bermuda grass (Cynoden dac- tylon); Saint Augustine Grass (Stenotaphrum secundatum)	
Baracoa skip- per	Polites baracoa	No	Grass sp.; polyphagous*	
Southern broken-dash	Wallengre- nia otho	No	Saint Augustine Grass (Steno- taphrum secundatum); Thin paspalum (Paspalum setaceum	

Journal of Zoological Research | Volume 02 | Issue 03 | July 2020

Notes: *Polyphagous refers to a wide variety of food plants; most common host plants are listed but these may not be the only host plants used by the species. **Lineria is the usual hostplant; Linum may be as well based on chemical composition comparisons^[79,81].

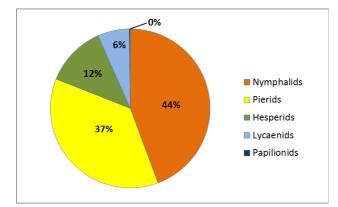


Figure 10. Pine Rockland Unit and Sample Area #7 were dominated by Nymphalids and Pierids, with a few Lycaenids and only one sighting of a Papilionid, which accounted for less than 0.002% of the total individuals observed and is represented by 0% on the graph

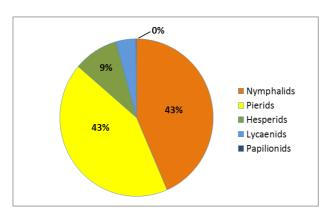
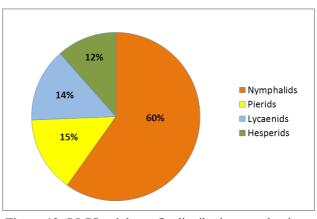
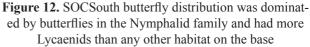


Figure 11. Species distribution in the practice Grenade Range and Boundary Canal Unit was dominated by the Nymphalid and Pierid families





The least represented species were swallowtails (Papilionid family), with only three individuals in one species, the giant swallowtail (*Papilio cresphontes*), which was also only seen in one count (Figure 13). There were seven species and 816 individuals of "whites and yellows" (Pierid family) counted, the most abundant being barred yellow (*Eurema daira*), which accounted for 79% of the Pierids and 30% of all species. Dainty sulphurs (*Nathalis iole*) were the second most abundant in the family, accounting for 9% of all of the Pierids. Other species observed were great southern white (*Ascia monuste*), large orange sulphur (*Phoebis agarithe*), little yellow (*Eurema lisa*), and orange-barred sulphur (Phoebis philea) (Figure 13).

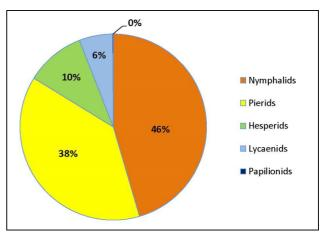


Figure 13. All butterfly families and abundance documented at Homestead Air Reserve Base counted by standard Pollard Walks from 9 May 2015 to 30 Dec. 2016. The Papilionid count consisted of only three individuals, which was less than 0.001% of the total individuals observed, statistically counted as "0%"

The very small butterflies known as "blues" accounted for 4% of all butterflies counted, in only two species, ceraunus blue (*Hemiargus ceraunus*) and cassius blue (*Lep*- *totes cassius*). Although both species are common, both butterflies are listed as endangered by the federal government ^[42], because of their similarity to the federally endangered Miami blue (*Cyclargus thomasi bethunebakerii*) ^[42]. Ceraunus blue was more common than cassius blue (Figure 13).

Only four species of "hairstreak" butterflies (Lycaenidae family), named for the tiny tail-like protrusions on their hindwings, were seen. Numbering just 20 individuals, they accounted for less than 1% of the butterfly species recorded. The most observed species was fulvous hairstreak (*Electrostrymon angelia*). There was only one each observed of mallow scrub-hairstreak (*Strymon istapa*), martial scrub-hairstreak (*Strymon martialis*), and gray hairstreak (*Strymon melinus*) (Figure 13).

The "Brushfoot" butterflies (Nymphalids) were the most abundant family observed at each survey, totaling 933 individuals in nine species. Gulf fritillary (*Agraulis vanillae*) butterflies accounted for 46% of all Nymphalids observed, and 34% of all butterflies observed, with 433 individuals. White peacocks (*Anartia jatrophae*) were the second most abundant.

We did not differentiate between the two possible Southeast Florida buckeye butterflies tropical buckeye (Junonia zonalis) and common buckeye (J. coenia) (see detailed note and citations regarding Junonia species and migration). Because buckeyes scatter quickly when approached, it was challenging to verify species consistently in the field. The majority were likely "tropical" as opposed to "common" because the host plant for the tropical buckeye, blue porterweed (Stachytarpheta jamaicensis), is abundant on the property. Tropical buckeyes do not migrate, but common buckeye does. However, they hybridize in locations where the migratory route of the common buckeye overlaps with the resident populations of the tropical species. For this reason, 'buckeye' species were counted as one group. (The third species, mangrove buckeyes (J. evarete) are not found on the base as there are no host plant mangroves on the surveyed property and this species does not migrate).

Zebra heliconian (*Heliconius charithonia*) was the next abundant species seen, and we also observed variegated fritillary (*Euptoieta claudia*), phaon crescent (*Phyciodes phaon*), julia heliconian (*Dryas iulia*), pearl crescent (*Phyciodes tharos*) and ruddy daggerwing (*Marpesia petreus*) (Figure 13).

There were 46 individuals counted in the milkweed butterfly family (Danaid), which are Nymphalids, 25 queens and 23 monarchs (Figure 13). No soldiers, the third Danaid species, were observed on base (pun intended)!

Skipper butterflies (Hesperidae family) were much less abundant than expected given the profusion and diversity of graminoid species in the grassy fields on the air base, as many skippers are grass feeders. Fourteen species were observed, totaling 199 individuals. The most abundant species was baracoa skipper (Polites Baracoa), representing 31% of all skippers observed. Longtailed skippers (Urbanus proteus) were the next abundant, followed by the Dorantes skipper (Urbanus dorantes). We also recorded fiery skipper (Hylephila phyleus), clouded skipper (Lerema accius), three-spotted skipper (Cymaenes tripunctus), tropical checkered skipper (Pyrgus oileus), monk skipper (Asbolis capucinus), ocola skipper (Panoquina ocola), sachem skipper (Atalopedes campestris), southern broken-dash skipper (Wallengrenia otho), southern skipperling (Copaeodes minimus), least skipper (Ancyloxypha numitor), neamathla skipper (Nastra neamathla), and palmetto skipper (Euphyes arpa) (Figure 13).

Shannon Diversity Index shows fairly high diversity (2.554) dominated by a few species (Simpson's Index of Dominance: 0.8612). The species evenness was low (0.692), and the skewness/Kurtosis was high (3.697/14.308).

6. Discussion

Tracks of land protected from further development and alteration, such as HARB and other military and reserve bases, act as vital refugia for plant and animal taxa, as well as providing connectivity between remaining natural areas, even in heavily urbanized surrounding matrices ^[30,49,55]. However, the natural areas within these agricultural-urbanized matrices may 'suffer from detrimental edge effects' [5-7,11,50,56], primarily because the natural 'edges' or ecotones no longer exist and the biotic taxa that may have lived within the transition zone between ecosystems cannot adapt to the changes between a natural area and an artificial matrix. Butterflies and other insects often require specific elements in 'landscape architecture' as well as host plants and nectar resources in order to persist in a location ^[20,57]. In addition, fire-maintained ecosystems such as pine rocklands suffer from fire suppression in urban areas ^[50].

There was a pronounced difference in the abundance of butterflies in the different units (Table 3). The highest number of species (34) and most individuals (1424) counted was in the Practice Grenade Range/Boundary Canal Unit, which had the most habitat diversity and greatest acreage. Weedy, overgrown, limestone outcrop areas such as the Pine Rockland and Sample Area 7 units hosted thirty species and we counted 469 individuals there. The lowest species count (29) and lower number of individuals (243) counted was in the SOCSouth Unit, which at that time was still undergoing restoration efforts.

	<u> </u>			
Common Name	Scientific Name	Pine Rock- land/ Sample Area 7	SOC- South	Practice Grenade Range/ Boundary Canal
Giant swallowtail	Papilio cres- phontes	1	-	2
Great southern white	Ascia monuste	2	-	24
Cloudless sulphur	Phoebis sennae	8	7	29
Orange-barred sul- phur	Phoebis philea	1	4	-
Large orange sulphur	Phoebis agarithe	1	4	7
Little yellow	Pyrisitia lisa	2	7	2
Barred yellow	Eurema daira	149	10	487
Dainty sulphur	Nathalis iole	9	2	60
Martial scrub-hair- streak	Strymon martia- lis	-	-	1
Mallow scrub-hair- streak	Strymon istapa	4	-	2
Fulvous hairstreak	Electrostrymon angelia	-	13	-
Gray hairstreak	Strymon meli- nus	-	1	-
Cassius blue	Leptotes cassius	1	8	18
Ceraunus blue	Hemiargus ceraunus	25	11	39
Zebra heliconian	Heliconius charithonia	4	6	53
Julia heliconian	Dryas iulia	2	-	7
Gulf fritillary	Agraulis vanil- lae	101	58	261
Variegated fritillary	Euptoieta clau- dia	11	18	3
Pearl crescent	Phyciodes thar- os	-	3	1
Phaon crescent	Phyciodes pha- on	3	1	29
Buckeye species	<i>Junonia</i> sp.	67	32	32
White peacock	Anartia jatrophe	12	7	203
Ruddy daggerwing	Marpesia petreus	-	2	1
Monarch	Danaus plexip- pus	2	3	18
Queen	Danaus gilippus	6	10	11
Long-tailed skipper	Long-tailed skipper Urbanus prote- us		6	48
Dorantes longtail	Urbanus dor- antes	_	3	20

Table 3. Butterfly species abundance as observed in the	
units surveyed on Homestead Air Reserve Base	

Tropical check- ered-skipper	Pyrgus oileus	-	-	6
Neamathla skipper	Nastra nea- mathla	-	-	1
Three-spotted skip- per	Cymaenes tripunctus	1	1	9
Clouded skipper	Lerema accius	6	-	5
Southern skipperling	Copaeodes minimus	1	-	1
Least skipper	Ancyloxypha numitor	2	-	7
Sachem skipper	Atalopedes campestris	-	4	1
Fiery skipper	Hylephila phyleus	8	1	4
Baracoa skipper	Polites baracoa	32	3	30
Southern bro- ken-dash	Wallengrenia otho	2	2	-
Palmetto skipper	Euphyes arpa	1	-	-
Monk skipper	Asbolis capuci- nus	4	1	2
Ocola skipper	Panoquina ocola	-	6	-
Total abundance		469	234	1424
Total species		30	29	34

While many land managers must think in big pictures (saving biomes for bears or whales), the micro-scale at which many insects live is something often overlooked: even small tracts of land, if providing necessary elements for survival, may be important for the persistence of rare and endangered endemic taxa ^[17,19,20,22,30,49,56,57]. Fire-driven and fire-adapted pine rockland habitats may contain as many as 536 plant taxa ^[37,58,59] and even small isolated fragments may contain exceeding rare or threatened species ^[38,59,60]. This is true for the HARB pine rockland unit, which contains four Florida state endangered plants, and over fifty native plants. Only nine non-native plants were found in the small pineland, which have since been eradicated.

The hostplants (larval food plants) for all butterfly species observed are found on the base, with the exception of the recorded food for the palmetto skipper, saw palmetto (*Serenoa repens*), (Table 2). It is possible that the palmetto skipper is utilizing the other palm species located on the base, or saw palmetto located in nearby critical butterfly units (Figure 3). A wide variety of nectar sources is also site, providing continuous bloom^[59,60] appropriate for the adults of all species (generally, small butterflies need small flowers and large butterflies need large flowers). Homestead is also a "low-income" community (per capita income is below \$18K)^[61], and there are many 'less-manicured' homes in the residential area,

which is beneficial for weedy overgrowth of nectar and host plants in the surrounding matrix. Although the agricultural fields surrounding the base may provide some additional host and nectar sources, pesticide and herbicide use is also frequent ^[6,35,50,62]. Florida has a yearround growing season.

HARB is located on the eastern coast of south Florida, along the "Atlantic Flyway," where birds, dragonflies and butterflies follow the trade winds to aid in migrating south or north, depending on season, increasing its value as a stop-over site and refugia. One author (SK) witnessed mass migrations of checkered whites (Pontia protodice) and great southern whites flying through southern Homestead, ovipositing and mating on the abundant peppergrass (Lepidium virginicum) growing along the edges of the agricultural fields, and then saw the farm workers come out soon after to spray pesticide-herbicide to kill any and all butterflies, eggs and larvae. Simply converting to agricultural fields from original habitats is destructive to most butterfly assemblages, especially in tropical and neo-tropical regions^[11,39,56]. The toxins from these anthropogenic chemicals are detrimental to development and survival of insect pest species in agricultural fields, but also affect non-target butterflies and beneficial insects [6,31-35,39,62].

Of the 40 butterfly species observed, half (50%) are long-distance migratory or at least exhibit a short distance but wide dispersal ^[63,64] (Table 2). Besides the well-known monarchs, great southern and checkered whites, and gulf fritillaries (so named because they migrate across the Gulf of Mexico), also migrate in swarms. Other butterflies migrate, but not long-distance, and some, such as the dainty sulphur, may disperse as far north as New York. Barred yellow, dainty sulphur, great southern whites, gulf fritillaries also exhibit periodic outbreaks or eruptions of large numbers of individuals, often during migratory or dispersal events ^[63,64].

The giant swallowtails were seen in May, when the citrus trees were in heavy flower and new foliar growth. Three or more broods are known to occur in south Florida, and it is odd that we observed only these three swallow-tails and no other swallowtail species. It may be that our surveys missed the main dispersal events for these butter-flies.

The relative abundance of fulvous hairstreaks may be attributed to the remaining regrowth of its only host plant, the Brazilian pepper tree, one of the most aggressive non-native species on the base. The tree is ubiquitous throughout South Florida, even in areas that have undergone restoration work. A Caribbean species, fulvous hairstreak was first recorded in Florida in the early 1970's, arriving by unknown means; it is a rare example of a naturalized butterfly species that has benefitted from non-native plants. Invasive plants and animals have been associated with decreases in native species regardless of the ecosystems involved and non-native predators may also influence the survival of adults and offspring ^[8,10-17,50,65-67].

It is also noteworthy to remember that less-optimal sites may act as "sinks" for some butterfly species, i.e., the primary host plant may not be available, so a female butterfly may choose inferior plants because that is all from which she has to choose at a remaining site ^[15,16,28-30,68]. In this scenario, the offspring may not survive, or may survive but not thrive, on the inferior or alternate host, causing the offspring to develop various inbred genetic faults or weakened immune systems, and/or the surviving adults may not be robust enough to mate and perpetuate the colony ^[15,19,27,29,30,68,69] Because the butterflies are actually occupying a site is not always an indication that the site is "high-quality habitat"; it may be all that is left for them ^[9,11,16,17,30,67,68].

For most butterfly species, we do not have the population viability analysis (PVA), which is how to determine if a colony is large enough to prevent collapse through genetic failure or food resource loss [30] and can calculate colony persistence for most animals. But what has been fairly well established is that habitat protection is of more importance and more telling for species survival than PVAs, because butterflies do not have the same kind of life history as mammals and avian species [30,40]. For example, Longcore and Osbourne ^[30] point out that a "molehill" may indeed be a "mountain" for animals that are the size of a dime or a quarter! Small urban preserves are increasingly valuable for the survival of rare plants and insects [16,17,30,40,49,66-68] and the risk of extinction increases with isolation from other sites ^[5,12,16,38,66] as well as connectivity between habitat patches and the surrounding matrix of those patches [6,16-18,66,70]

We were surprised that we did not see the federally endangered Bartram's scrub-hairstreak, or Florida leafwing butterflies on the base, as there are thousands of their sole host plant, pineland croton (*Croton linearis*) on the surveyed sites. One author (SK) spoke to retired HARB military personnel at a butterfly conference in 2015 who mentioned that Bartram's used to be present on the airbase during the 1950's and 60's. Possible reasons for extirpation of the butterflies include the increasing isolation of this site from the other 'critical butterfly units' and pine rockland fragments in Homestead and south Miami-Dade County, because of increasing development of the surrounding matrix. In addition, HARB was heavily damaged in Hurricane Andrew in 1992, and the presence of exotic animals and plants has exploded since then; there has been inconsistent maintenance over the years because of funding cuts and the absence of fire, as well as a number of smaller but damaging hurricanes.

Not all butterfly species are able to adapt to living in urban environments, although a few have managed to carve out a niche in domestic gardens and botanical reserves; the atala butterfly (*Eumaeus atala*), a former denizen of the disappearing pine rocklands, has made itself quite at home in private gardens since the 1980's with human assisted re-location programs ^[17,21,66,67,70,71]. It is unlikely that either Bartram's scrub-hairstreak or the Florida leafwing will take to living in metropolitan backyards, but one can hope that such an event will take place should they be provided with sufficient host plant, landscape architecture, and protection from urban pesticide use. In the meantime, HARB is acting as an important stop-over point and permanent refugia for butterflies and other migratory insects, such as dragonflies.

Acknowledgments

Michael J. Andrejko, GS-12 DAF Physical Scientist, is thanked for on-going support and guidance; members of the Broward County chapter of the North American Butterfly Society and biologist Cara Abbott (Institute for Regional Conservation) are thanked for survey help. We thank both Jeffery M. Marcus and Marc C. Minno for discussion on the *Junonia* species.

Note on Junonia species

We use the new species determination for the tropical buckeye as *Junonia zonalis*, according to genetic analysis of the genus by Lalonde^[72-74]. In the recent past, Turner and Parnell^[75] named the tropical buckeye as *Junonia genoveva* and the Mangrove Buckeye as *Junonia evarete*. There were no type specimens from the 1700's, only color illustrations in books published by Cramer^[76]. Recent observations by Neild ^[77] reversed these names, but most scientists and older field guides stay with the descriptions made by Turner and Parnell^[75]. Lalonde's seminal genetic work on the buckeye phylogeny is very valuable. It is known that the *Junonia* hybridize in South Florida and possibly elsewhere, complicating identification ^[72-74,76,78].

Declarations

Funding

Funding was supported by a grant from the United States

Department of Defense (FA6648-14-P-0023) to the Institute for Regional Conservation for surveys of butterflies and pollinators on Homestead Air Reserve Base, Homestead, FL.

Conflicts of Interest

The authors proclaim there are no conflicts of interest.

Availability of Data and Material

All data and material are available via the Homestead Air Reserve Base archives or the Institute for Regional Conservation with Department of Defense release.

Code Availability

Not applicable.

Authors' Contributions

CVDH directed the study, SK designed and executed the surveys, CVDH and SK analyzed the data, SK wrote the manuscript and CVDH provided editorial advice.

Ethics Approval

On behalf of, and having obtained permission from my co-author, I declare that:

(1) the material has not been published in whole or in part elsewhere except as an original biological report to the Homestead Air Reserve Base, Homestead, Florida;

(2) the paper is not currently being considered for publication elsewhere;

(3) both authors have been personally and actively involved in substantive work leading to the report, and will hold themselves jointly and individually responsible for its content;

(4) all relevant ethical safeguards have been met in relation to patient or subject protection, or animal experimentation.

Consent to Participate

Not applicable.

Consent for Publication

Permission to publish was granted by Timothy F. Norton, 482d Fighter Wing Public Affairs, Homestead Air Reserve Base, Homestead FL, on 11 Nov 2019. (786) 415-7330

References

[1] Myers N, Mittermeier RA, Mittermeier CG, Da Fonseca GAB. Biodiversity hotspots for conservation priorities[J]. Nature, 2000, 403: 853-858.

- [2] No author. Born of fire: pine rockland[R]. Miami-Dade County, n.d.
- [3] International Union for the Conservation of Nature and Natural Resources. Accessed October 6, 2016 at https://www.iucn.org/content/largest-sub-tropical-wilderness-reserve north-america. 2016.
- [4] Tilden J. San Francisco's vanishing butterflies[J]. Lepidoptera News, 1956, 10: 133-1445.
- [5] New TR, Sands DPA. Conservation concerns for butterflies in urban areas of Australia[J]. Journal of Insect Conservation, 2002, 6: 207-215.
- [6] Bergman KO, Askling J, Ekberg O, Ignell H, Wahlman H, Milberg P. Landscape effects on butterfly assemblages in an agricultural region[J]. Ecography, 2004, 27: 619-628.
- [7] McKinney ML. Effects of urbanization on species richness: a review of plans and animals[J]. Urban Ecology, 2008, 11: 161-176.
- [8] Minno MC. Butterfly extinctions in south Florida[J]. American Butterflies, 2010, 18: 16-22.
- [9] Fattorini S. Insect extinction by urbanization: a long-term study in Rome[J]. Biological Conservation, 2011, 144: 370-375.
- [10] Olle D. Feeling blue in Miami as we watch the largest extinction of United States Butterflies[J]. American Butterflies. 2011, 213: 4-14. Fall/Winter. http://www.naba.org/pubs/ab213_4/ab213_4_ South_Florida_Imperiled_Butterflies.pdf
- [11] Aronson M, LaSorte FA, Nilon CH, Katti M, Goddard MA, Lepczyk CA, Warren PS, Williams NSG, Cilliers S, Clarkson B, Dobbs C, Dolan R, Hedblom M, Klotz S, Kooijmans JL, Kühn I, MacGregor-Fors I, McDonnell M, Mörtberg U, Pyšek P, Siebert S, Sushinsky J, Werner P, Winter M. A global analysis of the impacts of urbanization on bird and plant diversity reveals key anthropogenic drivers[J]. Proceedings of the Royal Society B, 2014, 281: 20133330.

DOI: http://dx.doi.org/10.1098/rspb.2013.3330

- [12] Dirzo R, Young HS, Galetti M, Ceballos G, Isaac NJB, Collen B. Defaunation in the Anthropocene. [J] Science, 2014, 345: 401-406.
 DOI: 10.1126/science.1251817
- [13] Ghazoul J. Alien abduction: disruption of native plant-pollinator interactions by invasive species[J]. Biotropica, 2004, 36: 156-164.
- [14] Didham RK, Tylianakis JM, Gemmell NJ, Rand TA, Ewers RM. Interactive effects of habitat modification and species invasion on native species decline[J]. Trends in Ecological Evolution, 2007, 22: 489-496.

- [15] Wagner DL, van Driesche RG. Threats posed to rare or endangered insects by invasions of nonnative species[J]. Annual Review of Entomology, 2010, 55: 547-568.
- [16] Taron D. Managing Land for Butterflies[M]. In Daniels JC, (Ed.) Butterfly Conservation in North America. Efforts to help save our charismatic microfauna. Springer Science + Business Media B.V., 2015.

DOI: 10.1007/978-94-017-9852-5; ISBN: 978-017-9851-8

[17] Ramírez-Restrepo L, Koi S, MacGregor-Fors I. Tales of urban conservation: Eumaeus butterflies and their threatened cycad hostplants[J]. Urban Ecosystems, 2016. DOI: 10.1007/s11252-016-0599-0

[18.]Haddad NM, Baum KA. An experimental test of

- corridor effects on butterfly densities[J]. Ecology Applied, 1999, 9(2): 623-633. [19] Hardy PB, Dennis RLH. The impact of urban devel-
- opment on butterflies within a city region[J]. Biodiversity and Conservation, 1999, 8: 1261-1279.
- [20] Hunter MD. Landscape structure, habitat fragmentation and the ecology of insects[J]. Agricultural and Forest Entomology, 2002, 4: 159-166.
- [21] Restrepo LR, Halffter G. Butterfly diversity in a regional urbanization mosaic in two Mexican cities[J]. Landscape and Urban Planning, 2013, 115: 39-48.
- [22] Ramírez-Restrepo L, MacGregor-Fors I. Butterflies in the city: a review of urban diurnal Lepidoptera[J]. Urban Ecosystems. Springer Science+Business media New York, 2016. Published online 11 July. DOI: 10.1007/s11252-016-1579-4
- [23] Small JK. Flora of Miami. Being descriptions of the seed-plants growing naturally on the Everglade Keys and in the adjacent Everglades, southern Peninsular Florida[M]. Published by the author New York, 1913: 206.
- [24] Small JK. Exploration in south Florida in 1915[J]. Journal of the New York Botanical Garden, 1916: 37-45.
- [25] Small JK. From Eden to Sahara Florida's tragedy[M]. The Science Press Company, Lancaster, PA, 1929: 129.
- [26] Small JK. Flora of Miami. Being descriptions of the seed-plants growing naturally on the Everglade Keys and in the adjacent Everglades, southern Peninsular Florida[M]. Published by the author New York, 1913: 206.
- [27]Zarzycki K, Dabrowski J. Food plants of burnets (Zygaena F., Lepidopt., Zygaenidae) and the dy-

ing-out of these moths in the Pieniny Mts. (Poland) [J]. Acta Societatis Botanicorum Poloniae, 1986, 55(3): 343-359

- [28.]Pulliam HR. Sources, sinks and population regulation[J]. American Naturalist, 1988, 132(5): 652-661.
- [29] Saccheri I, Kuussaari M, Kankare M, Vikman P, Fortellus W, Hanski I. Inbreeding and extinction in a butterfly metapopulation[J]. Nature, 1998, 392: 491-494.
- [30] Longcore T, Osborne KH. Butterflies are not grizzly bears: Lepidoptera conservation in practice. [M]. In Daniels JC, (Ed.) Butterfly Conservation in North America. Efforts to help save our charismatic microfauna. Springer Science + Business Media B.V., 2015,

DOI: 10.1007/978-94-017-9852-5. ISBN: 978-017-9851-8

- [31] Pimentel D. Amounts of pesticides reaching target pests: environmental impacts and ethics[J]. Journal of Agricultural and Environmental Ethics, 1995, 8: 17-29.
- [32] Pimentel D. Pesticides and pest control[M]. In Peshin R and A Dhawan (eds) I. Springer, Netherlands, 2009: 83-87.
- [33] Pimentel D. Environmental effects of pesticides on public health, birds and other organisms[C]. 2011. Accessed at: http://rachels-carson-of-today.blogspot.

com/2011/02/environmental-effects-of-pesticides-on.html

- [34] Pimentel D, Hart K. Pesticide Use: Ethical, Environmental, and Public Health Implications[M]. In: Gaston W, Shurr E (Eds.) New Dimensions in Bioethics: Science, Ethics and the Formulation of Public Policy, Kluwer Academic Publishers, Boston, 2011, 30: 997-1005.
- [35] Hoang TC, Pryor RL, Rand GM, Frakes RA. Use of butterflies as nontarget insect test species and the acute toxicity and hazard of mosquito control insecticides[J]. Environmental Toxicology and Chemistry, 2011, 30: 997-1005.
- [36] Badalíková B. Influence of soil tillage on soil compaction[M]. Ch 2. In Dedousis AP, Bartzanas T (Eds.) Soil engineering. 2010. 230 p. Accessed October 6, 2016 at http://www.springer.com/978-3-642-03680-4.\
- [37] Snyder JR, Hendron A, Robertson WB. South Florida Rockland[M]. In Myers RA, Ewel JJ (Eds.) Ecosystems of Florida. Orlando: University of Central Florida, 1990: 230-277.
- [38] New TR. Conservation of Lycaenidae (Butterflies)

[M]. 1993: 173.

- [39] Bonebrake TC, Poniosio LC, Boggs CL, Ehrlich PR. More than just indicators: A review of tropical butterfly ecology and conservation[J]. Biological Conservation, 2010, 143: 1831-1841.
- [40] Diamond J, Heinen JT. Conserving rare plants in locally-protected urban forest fragments: A case study from Miami-Dade County, Florida[J]. Urban Forests and Urban Greening, 2016, 20: 1-11. DOI: 10.1016/j.ufug.2016.07.008
- [41] United States Fish and Wildlife Service. 2015. Accessed 9 January 2017 at: https://ecos.fws.gov/ecp0/reports/species-list-ed-by-state-report?state=FLandstatus=listed.
- [42] United States Fish and Wildlife Service. n.d.
- [43] Endangered and Threatened Species Management and Conservation Plan. n.d.
- [44] Pollard E, Elias DO, Skelton MJ, Thomas JA. A method of assessing the abundance of butterflies in Monk's Wood National Nature Reserve in 1973[J]. Entomological Gazette, 1973, 26:79-88.
- [45] Kremen C. Butterflies as ecological and biodiversity indicators[J]. Wings, 1992a, 16: 14-17.
- [46] McGeoch M. The selection, testing and application of terrestrial insects as bioindicators[J]. Biological Review, 1998, 73:181-201.
- [47] Nowicki P, Settele J, Henry P-Y, Woyciechowski M. Butterfly monitoring methods: the ideal and the real world. [J] Israel Journal Ecology and Evolution, 2008, 54: 69-88.
- [48] Gerlach J, Samways M, Pryke J. Terrestrial invertebrates as bioindicators: an overview of available taxonomic groups[J]. Journal of Insect Conservation, 2013, 17(4): 831-850.
- [49] Cizek O, Vrba P, Benes J, Hrazsky Z, Koptik J, Kucera T, Marhoul P, Zamecnik J, Konvicka M. Conservation potential of abandoned military areas matches that of established reserves: plants and butterflies in the Czech Republic[J]. PLoS One, 2013, 8(1): e53124.

DOI: 10.1371/journal.pone.0053124

- [50] Gianni HC, Heinen JT. Miami-Dade County's Environmentally Endangered Lands Covenant Program: Creating Protected Areas on Private Lands via Financial Incentives[J]. Natural Areas Journal, 2014, 34(3): 338-345.
- [51] United States Department of the Air Force. Integrated Natural Resources Management Plan for Homestead Air Reserve Base, Homestead, Florida. Volume II. Appendices. Biological Resources. Appendix G (1999), 2009.
- [52] International Union for the Conservation of Nature

and Natural Resources. 2016. Accessed October 6, 2016. Accessed at: https://www.iucn.org/content/largest-sub-tropical-wilderness-reserve north-america.

- [53] Lott K, Naberhaus T, Butterflies and Moths of North America. 2017.
- [54] Glassberg J, Minno MC, Calhoun JV. Butterflies through Binoculars. A field, finding, and gardening guide to butterflies in Florida[M]. Oxford University Press, 2000: 243.
- [55] Haddad NM, Baum KA. An experimental test of corridor effects on butterfly densities[J]. Ecology Applied,1999, 9(2): 623-633.
- [56] Brook BW, Sodhi NS, Ng PKL. Catastrophic extinctions follow deforestation in Singapore[J]. Nature, 2003, 424: 420-423.
- [57] Brunzel S, Elligsen H, Frankl R. Distribution of the Cinnabar moth Tyria jacobaea L. at landscape scale: use of linear landscape structures in egg laying on larval hostplant exposures[J]. Landscape Ecology, 2004, 19: 21-27.
- [58] Bradley KA. Assessment of rare plants and pine rockland habitat at proposed US Army Special Operations Command South Headquarters adjacent to the US Air Reserve Base, Homestead Florida[R]. Institute for Regional Conservation, 2009: 13.
- [59] Gann GD, Stocking CS, and Collaborators. The Floristic Inventory of South Florida Database Online. The Institute for Regional Conservation, Delray Beach, Florida. Published from 2001-2014 under the authorship of Gann, GD, Bradley KA, Woodmansee SW, 2001-2019.
- [60] Gann GD, Bradley KA, Woodmansee SW. Rare plants of South Florida: Their history. Conservation and restoration[M]. Institute for Regional Conservation, 2002.
- [61] United States Census Bureau. 2015. Accessed at http://www.census.gov/quickfacts/table/ PST045215/1232275.
- [62] Bargar TA. Risk assessment for adult butterflies exposed to the mosquito control pesticide naled[J]. Environmental Toxicology and Chemistry, Setac Press, 2012, 31: 885-891. http://onlinelibrary.wiley.com/.
- [63] Walker TJ. Butterfly migration from and to peninsular Florida[J]. Ecological Entomology, 1991, 16: 241-252.
- [64] Cech R, Tudor G. Butterflies of the East Coast. An Observer's Guide[M]. Princeton University Press, 2005: 345.
- [65] Langeland KA, Burks KC, Eds. Identification and biology of non-native plants in Florida's natural ar-

eas inventory areas[M]. University of Florida IFAS distribution, Gainesville, FL. 1998.

- [66] Koi S. Ecology and Conservation of Eumaeus atala Poey 1832 (Lepidoptera: Lycaenidae)[D]. University of Florida, 2013: 295.
- [67] Koi S, Daniels JC. New and revised life history of the Florida hairstreak Eumaeus atala (Lepidoptera: Lycaenidae) with notes on its current conservation status[J]. Florida Entomologist, 2015, 98(4): 1134-1147.
- [68] Koi S. A butterfly picks its poison[J]. Entomology, Ornithology and Herpetology, Current Research, 2016, 06: 1-10.
- [69] Frankham R, Ralls K. Inbreeding leads to extinction[J]. Nature, 1998, 392: 441-442.
- [70] Smith E. A field study and re-establishment of the butterfly Eumaeus atala (Lycaenidae) in Miami-Dade County, Florida[D]. Florida International University, 2000: 125.
- [71] Koi S. Nectar sources for Eumaeus atala[J]. Florida Entomologist. 2008, 91: 118-120.
- [72] Lalonde MML, Marcus JM. Back to the future: Updates on the Invasion History of Junonia Butterflies in Florida and the Mystery of Chokoloskee[J]. Journal of the Lepidopterists Society. 2020, 74(2): 83-94. https://doi.org/10.18473/lepi.74i2.a3
- [73] Lalonde MML, Marcus JM. Entomological time travel: reconstructing the invasion history of the buckeye butterflies (genus Junonia) from Florida, USA[J]. Biological Invasions, 2019. https://doi.org/10.1007/s10530-019-01948-4.
- [74] Lalonde MM, McCullagh BS, Marcus JM. The taxonomy and population structure of the buckeye butterflies (Genus Junonia, Nymphalidae: Nymphalini) of Florida, USA[J]. Journal of the Lepidopterists' Society, 2018, 72(2): 97-115. https://doi.org/10.18473/lepi.v72i2.a2.
- [75.]Turner YW, Parnell JR. The identification of two species of Junonia Hübner (Lepidoptera: Nymphalidae), J. evarete and J. genoveva in Jamaica[J]. Journal of Research on the Lepidoptera, 1985, 24: 142-153.
- [76] Lalonde MML. Biogeography and genetic population structure of the buckeye butterflies (Genus Junonia) in the Western hemisphere: Patterns of hybridization, dispersal and speciation. [D] University of Manitoba, 2016.
- [77] Neild AFE. The Butterflies of Venezuela. Part 2. Nymphalidae II (Acraeinae, Libytheinae, Nymphalinae, Ithomiinae, Morphinae). A comprehensive guide to the identification of adult Nymphalidae, Papilionidae, and Pieridae[M]. Meridian Publica-

tions, London, 2008.

- [78] Gemmel AP, Marcus JM. A tale of two haplotype groups: Evaluating the New World Junonia ring species hypothesis using the distribution of divergent COI haplotypes[J]. Systematic Entomology, 2015, 40(3): 532-546. DOI: 10.1111/syen.12120
- [79] Sigma-Aldrich. Flaxseed (Linum usitatissmum)[R]. 2010. Accessed at https://www.sigmaaldrich.com/life-science/nutrition-research/learning-center/plant-profiler/linum-usitatissimum.html.
- [80] Cheriet T, Mancini I, Seghiri R, Benayache F, Benayache S. Chemical constituents and biological activities of the genus Linaria (Scrophulariaceae)[J]. Natural Products Research, 2015, 29(17): 1589-613. DOI: 10.1080/14786419.2014.999243
- [81] Mizuochi K, Tanaka T, Kouno I, Fujioka T, Yoshimura Y, Ishimaru K. New iridoid diesters of glycopyranose from Linaria canadensis (L.) Dum[J]. Journal of Natural Medicine, 2010, 65: 172-5, Jan. Accessed at: https://www.ncbi.nlm.nih. gov/pubmed/20635154. DOI: 10.1007/s11418-010-0441-6